

## Beyond social networks contents: how Social Media Geographic Information may support spatial planning analysis

Pierangelo Massaa, Roberta Florisa, Michele Campagnaa

<sup>a</sup> University of Cagliari, Cagliari, Italy (<u>pmassa@unica.it</u>, <u>roberta.floris@unica.it</u>, <u>campagna@unica.it</u>)

Key-words: SMGI, VGI, Spatial Planning, Data analysis, Data visualization.

#### Introduction

Since the last 20 years, Information and Communication Technologies (ICTs), the Internet, and more recently the Web 2.0 platforms have fostered the entry of novel technologies into people's daily life. Current innovations are easing the production, the sharing and the access of multimedia contents that are autonomously generated and consumed by millions of users worldwide through web platforms or social networks sites, namely User-Generated Contents (UGCs) (Krumm et al. 2008). The wealth of UGCs, daily disseminated through the Internet, is potentially transforming the Web in a novel source of digital Geographic Information (GI) (Elwood et al. 2012), inasmuch most of the shared contents embed a spatial reference, thanks to the availability of global positioning system (GPS) and sensors in handheld devices, as because of the advanced well as, functionalities for georeferencing offered by geo-browsers or location-based social networks, utilized contents' during production.

This phenomenon is enabling the forecasted convergence of social media and GIS (Sui Goodchild 2011). facilitating interactions and the building up of constructive dialogues regarding places and social issues among users. Indeed, the broadening of the GI collection, use and diffusion, from a small group of experts to potentially the whole community, may trigger major changes to maps production and consumption (Engler et al. 2014), leading toward new scenarios οf

cartographic interactivity (Roth 2013) and, eventually, guiding the renaissance of GI (Hudson-Smith and Crooks 2008). At the same time, the contemporary ICTs diffusion and GI availability may foster noteworthy innovations in spatial planning methodologies and practices, potentially allowing new modes of working, communicating and participating.

Commonly, georeferenced UGCs referred to as Volunteered Geographic Information (VGI), stressing the voluntary role hired by users for freely collecting and contributing GI related to the geographic world in a bottom-up approach (Goodchild 2007). Particularly, a VGI subset called Social Media Geographic Information (SMGI) (Campagna 2014), namely GI implicitly and/or explicitly produced and shared through social network sites, may disclose notable opportunities for spatial planning analysis, allowing not only the collection of quantitative GI but also the extraction of qualitative data regarding users' perceptions on phenomena in space and time. However, the opportunities for using **SMGI** spatial planning methodologies have to deal with major challenges related to data accessibility, management, quality and analysis. In fact, SMGI owns Big Data nature because of huge data volume, fast cycles of production and consumption, as well as, heterogeneous, unstructured and often noisy data streams, and, unfortunately, the traditional spatial analysis methods and techniques may be not fully suitable to address these hurdles to



fully exploit this information in practices. Despite in literature an increasing number of approaches is proposed, the access to SMGI by the public is still rather limited (Lazer et al. 2009) and common methods and tools to take advantage of this information still lack.

In the light of these considerations, the paper investigates the SMGI data model, assessing its inherent differences from traditional vector datasets and focusing on the additional featured dimensions. Afterwards, a number of analytical options, which may be accessible to planners and practitioners to enrich the spatial planning knowledge basis through SMGI, are discussed. In this regard, several examples are provided with reference to a number of case studies carried out by the authors, wherein SMGI is proficiently used to support urban and regional planning analysis. Finally, a critical discussion is drawn from the results, arguing the potential relevance of SMGI for supporting spatial planning and identifying future research agenda.



#### Methodology

The wealth of SMGI, offering insights on users' concerns and freely accessible through the Internet by social media Application Programming Interfaces (APIs), may disclose opportunities to monitor opinions and perceptions of users about experienced phenomena, as well as, their movements and behaviours in urban environments. However, major issues may limit these opportunities, such as the lack of user-friendly tools to collect and to manage huge unstructured datasets and the particular data model of SMGI, which may be barely processed through standard methods without a loss of information.

While the former issue is starting to be addressed by new tools emerging to deal with Big Data, the latter issue may need the formalization of novel analytics methods in order to fully exploit the contents embedded in the different dimensions of SMGI. As a matter of fact, SMGI is inherently different from usual vector spatial datasets, which contain exclusively spatial and thematic attributes. SMGI data model features spatial, temporal, user and multimedia dimensions, thus extending the range of analytical opportunities. In addition, in certain cases, SMGI supplies a preference dimension too, namely the social networks community's appreciation about a topic, expressed through scores, stars or likes/dislikes, thus further expanding the analysis options (Campagna et al. 2015). Moreover, any web platform used to create and disseminate SMGI may present specific features regarding contents' production and sharing, causing issues in integrating and analysing information collected from different sources. Particularly, the multimedia dimension (i.e. text, picture, audio, video) makes it difficult to properly investigate this information by means of traditional query languages, exclusively. In order to better explain the particular nature of SMGI, Figure 1 shows the graphical representation of a general SMGI data model, identifying the available analytical dimensions and exposing the differences from traditional vector datasets.

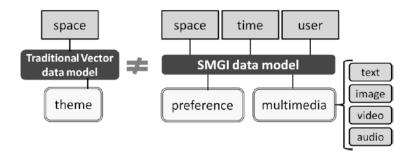


Fig. 1. SMGI data model (adapted from Campagna 2014).

From an analytical perspective, any framework should include not only common spatial analysis methods, but also new tightly integrated methods in order to deal with temporal, user and multimedia dimensions. In this regard, the authors propose a framework to fully exploit SMGI, namely SMGI Analytics, for enriching the knowledge basis about the local context and for supporting spatial planning practices. Operatively, the framework consists of several analytic methods, which may be used in different scenarios for investigating spatial and temporal patterns, as well as users' behaviors, movements and preferences. In the next section, the methods are briefly described with reference to results obtained from several case studies conducted by the authors using SMGI collected from different social media platforms. Despite the differences in the studies' purposes, the first step, required to conduct investigations on SMGI, is always data collection, which is carried out by querying social networks APIs by means of natural language, temporal, spatial and/or user queries. With regards to the case studies presented in



this paper, SMGI data are collected from Instagram, Foursquare, Booking.com and TripAdvisor through spatial and temporal queries, exploiting the functionalities of ad-hoc tools, developed by the authors, to access, extract and manage this kind of data directly in GIS environment.

#### Results and discussion

The SMGI Analytics framework consists of several methods, which may be used to elicit knowledge useful for different planning scenarios, such as:

- Spatial analysis of users' interests. SMGI may be used to investigate the patterns of users' interest in space by density and/or clustering functions. Overlying official information and SMGI may offer hints to public authorities to understand which places attract the major interest and how they are perceived by users. An example is shown in Figure 2A, where Instagram SMGI is used to detect clusters of highly visited areas in the Poetto Beach of Cagliari municipality, meanwhile Foursquare SMGI is used to identify the venues potentially causing the attraction phenomenon within the identified clusters (Floris et al. forthcoming).
- Spatial statistics on users' preferences. SMGI collected by spatial units may enable the
  spatial statistic analysis of users' preference. An example is given in Figure 2B, where the
  hot-spot analysis is applied at the regional scale in Sardinia (Italy) on SMGI collected
  from Booking.com and TripAdvisor social platforms, to quantitatively study the
  distribution by municipality of positive users' assessments and to investigate the reasons
  behind users' preferences for certain specific destinations or areas (Floris and Campagna
  2014).
- Multimedia contents analysis. SMGI multimedia contents might be analysed to extract
  further useful insights. However, albeit currently available texts analytics may enable the
  investigation of natural language texts, the extraction of knowledge from other
  multimedia contents is more difficult thus far.
- Temporal analysis of users' patterns. SMGI may allow studying when specific destinations, neighbourhoods, public spaces, or other services are used during different time periods. An example is shown in Figure 3, where Instagram SMGI, related to a public space in the Cagliari municipality, namely the Regional Park of Molentargius and the Poetto Beach, is examined to identify users' utilization patterns of these areas during different periods (Massa 2016). The temporal patterns of weekdays and weekends show notable similarities, while patterns of monthly distribution expose evident differences between summer and winter.
- Users' behavioural analysis. SMGI may enable the investigation of users' behaviours in space and time. Moreover, the user dimension might be used to segment local community's contributors in groups according to common demographic characteristics, preferences and habits, leading toward the potential application of user profiling into spatial planning methodologies (Massa, ibidem).
- Combination of several analytical methods. A combination of SMGI Analytics methods
  may foster to gain further insights about what people discuss and perceive, as well as,
  how they interact, move and behave both in space and time, allowing in detail
  investigation of urban environments and local communities (Campagna et al. ibidem).

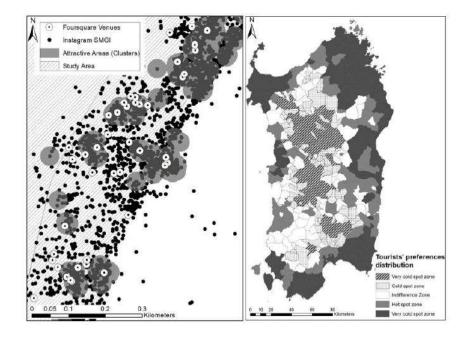


Fig. 2.A. Spatial analysis of users' interests at the local scale. B. Spatial statistics on users' preferences at the regional scale SMGI data model (adapted from Campagna 2014).

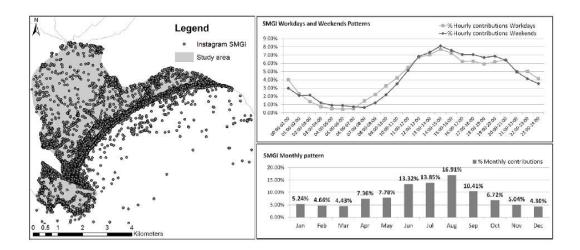


Fig. 2. Temporal analysis of users' patterns

The aforementioned SMGI Analytics methods, as well as the provided results provide a picture demonstrating how this type of information might be proficiently used in spatial planning domain to enrich the available knowledge basis with further information usually excluded from practices. As a matter of fact, SMGI might be used to elicit information, not only about the physical geography of places, but, overall, to gain insights about the perceptions, the concerns and the habits in space and time by the involved community, adding a multifaceted perspective for spatial planning and decision-making.



#### **Conclusions**

The contribution discusses the increased availability of SMGI over the global Internet and the opportunities that this type of information may provide to support spatial planning analysis. Currently, the wealth of information enclosed in SMGI may be used to investigate both quantitatively and qualitatively urban environments and local community preferences and habits, greatly extending the range of analytic options.

Nevertheless, in spite of notable opportunities for analysis, it is necessary to be aware that SMGI should not be considered representative of the whole local community. As a matter of fact, social networks are differently used by diverse population groups, which may strongly affect the phenomena under observation with their preferences and cultural biases. Social networks' growth trends suggest that in the future a wider diffusion of these services might occur across all population groups; however, at the time being, different analytical approaches, built upon several platforms, might be required to investigate local context and users' dynamics, appropriately. Furthermore, a number of issues should be further investigated and better understood including the issue of privacy and reliability of shared information. However, early results may be considered very promising and may open alleys for future research streams oriented at fully exploit the SMGI potential in spatial planning practices.

#### References

Campagna, Michele, et al. 2015. "The Role of Social Media Geographic Information (SMGI) in Spatial Planning." *Planning Support Systems and Smart Cities*. Springer International Publishing 41-60.

Campagna, Michele. 2014. "The geographic turn in Social Media: opportunities for spatial planning and Geodesign." *Computational Science and Its Applications–ICCSA 2014*. Springer International Publishing 598-610.

Elwood, Sarah, Michael F. Goodchild, and Daniel Z. Sui. 2012. "Researching volunteered geographic information: Spatial data, geographic research, and new social practice." *Annals of the association of American geographers* 102.3: 571-590.

Engler, Nate J., Teresa Scassa, and D. R. Fraser Taylor. 2014. "Cybercartography and volunteered geographic information." *Modern Cartography Series* 5: 43-57.

Floris, Roberta, and Michele Campagna. 2014. "Social media geographic information in tourism planning." *Tema. Journal of Land Use, Mobility and Environment.* 

Goodchild, Michael F. 2007. "Citizens as voluntary sensors: spatial data infrastructure in the world of Web 2.0." *International journal of spatial data infrastructures research*.

Hudson-Smith, Andrew, and Andrew Crooks. 2008. "The renaissance of geographic information: neogeography, gaming and second life."

Krumm, John, Nigel Davies, and Chandra Narayanaswami. 2008. "User-generated content." *IEEE Pervasive Computing* 4: 10-11.

Lazer, David, et al. 2009. "Life in the network: the coming age of computational social science." *Science (New York, NY)* 323.5915: 721.

Massa, Pierangelo. 2016. "Social Media Geographic Information (SMGI): opportunities for spatial planning and governance." Doctoral dissertation.



Roth, Robert E. 2013. "Interactive maps: What we know and what we need to know." *Journal of Spatial Information Science* 2013.6: 59-115.

Sui, Daniel, and Michael Goodchild. 2011. "The convergence of GIS and social media: challenges for GIScience." *International Journal of Geographical Information Science* 25.11: 1737-1748.





### 9th International Conference on Innovation in Urban and Regional Planning

### e-agorà/e-άγορά for the transition toward resilient communities

Conference Proceedings Book ISBN 978-88-9052-964-1













### INPUT 2016 "e-agorà/e-άγορά for the transition toward resilient communities"

Conference Proceedings from the INPUT2016 Conference in Turin (14th-15th September 2016)

#### **INPUT2016 CONFERENCE COMMITTEE**

Arnaldo Cecchini, University of Sassari

Dino Borri, Polytechnic University of Bari

Valerio Cutini, University of Pisa

Alessandro Plaisant, University of Sassari

Giovanni Rabino, Polytechnic University of Milan

Giuseppe Las Casas, University of Basilicata

Michele Campagna, University of Cagliari

Andrea De Montis, University of Sassari

Corrado Zoppi, University of Cagliari

Romano Fistola, University of Sannio

Rocco Papa, University of Naples "Federico II"

Patrizia Lombardi, Politecnico di Torino

Giovanni Colombo, ISMB Istituto Superiore Mario Boella

Giulio Mondini, SiTI Higher Institute on Territorial Systems for Innovation

#### **INPUT2016 ORGANISING COMMITTEE**

Cristiana D'Alberto, ISMB Istituto Superiore Mario Boella

Maria Cristina Longo, SiTI Higher Institute on Territorial Systems for Innovation

Stefania Mauro, SiTI Higher Institute on Territorial Systems for Innovation

Luisa Montobbio, Politecnico di Torino

Cinzia Pagano, Politecnico di Torino

**Edited by** Giovanni Colombo (ISMB Istituto Superiore Mario Boella), Patrizia Lombardi (DIST - Politecnico di Torino), Giulio Mondini (SiTI Higher Institute on Territorial Systems for Innovation)

**Editorial coordination** by Stefania Mauro

**Graphic design by Sara Oggero (ISMB)** 

ISBN 978-88-9052-964-1

#### **INPUT2016 SCIENTIFIC COMMITTEE**

Ivan Blecic, University of Cagliari

Dino Borri, Polytechnic University of Bari

Grazia Brunetta, Politecnico di Torino

Edoardo Calia, ISMB Istituto Superiore Mario Boella

Domenico Camarda, Polytechnic University of Bari

Michele Campagna, University of Cagliari

Alessandra Casu, University of Sassari

Arnaldo Cecchini, University of Sassari

Giovanni Colombo, ISMB Istituto Superiore Mario Boella

Grazia Concilio, Polytechnic University of Milan

Tanja Congiu, University of Sassari

Valerio Cutini, University of Pisa

Andrea De Montis, University of Sassari

Giovanna Fancello, Paris-Dauphine University

Romano Fistola, University of Sannio

Sabrina Lai, University of Cagliari

Giuseppe Las Casas, University of Basilicata

Federica Leone, University of Cagliari

Sara Levi Sacerdotti, SiTI Higher Institute on Territorial Systems for Innovation

Patrizia Lombardi, Politecnico di Torino

Giampiero Lombardini, Università degli Studi di Genova

Enrico Macii, Politecnico di Torino

Fabio Manfredini, Polytechnic University of Milan

Stefania Mauro, SiTI Higher Institute on Territorial Systems for Innovation

Giulio Mondini, SiTI Higher Institute on Territorial Systems for Innovation

Eugenio Morello, Polytechnic University of Milan

Beniamino Murgante, University of Basilicata

Silvie Occelli, IRES Piemonte

Andrea Pacifici, ISMB Istituto Superiore Mario Boella

Rocco Papa, University of Naples "Federico II"

Paola Pittaluga, University of Sassari

Alessandro Plaisant, University of Sassari

Giovanni Rabino, Polytechnic University of Milan

Bernardino Romano, Università degli Studi dell'Aquila

Marco Santangelo, Politecnico di Torino

Francesco Scorza, University of Basilicata

Matteo Tabasso, SiTI Higher Institute on Territorial Systems for Innovation

Valentina Talu, University of Sassari

Andrea Trunfio, University of Sassari

Andrea Vesco, ISMB Istituto Superiore Mario Boella

Angioletta Voghera, Politecnico di Torino

Corrado Zoppi, University of Cagliari



### **Table of Content**

INPUT 2016 is the ninth meeting with the name INPUTArnaldo Cecchini	10
INPUT 2016 "e-agorà/e-άγορά for the transition toward resilient commun <sup>Giovanni</sup> Colombo	ities" 11
	12
STeHeC - Smart Territories and Healthy Cities	12
The role of urban cyclability in promoting public health	13
Stefano Capolongo, Lorenzo Boati, Maddalena Buffoli, Marco Gola, Alessandra Oppio and Andrea Rebecchi	
Social inclusion and use of equipped public space for physical activity. Analysis and pro	motion
prospects	19
Rossella Maspoli	
Beyond geospatial visualisation: maps for health research	25
Enrico Cicalò	
Urban Form from the Pedestrian Point of View: Spatial Patterns on a Street Network	32
Alessandro Araldi and Giovanni Fusco	
3D Modelling from Urban Environment to Internal Management of Buildings	39
Maurizio Minchilli, Elena Carta, Barbora Slabeciusová and Loredana Tedeschi	
Appropriate Technologies and Deprived Neighbourhoods: Making Technologies Work fo	
Inclusive Urban Development	46
Arnaldo Cecchini, Valentina Talu and Andrea Vesco	
Planning, managing and empowering while pursuing change: integrating community making and geographic information technologies	-
Barbara Dovarch	
Flexible Design to Territory Smart User-Centered	60
Cristiana Cellucci and Daniela Ladiana	
Integrated Accessibility: a Macro-Requirement for the Healthy City	65
Filippo Angelucci and Michele Di Sivo	
Environment – Cities – Users: a multidisciplinary approach for the quality of urban spac	es71
Angela Giovanna Leuzzi, Roberta Cocci Grifoni, Maria Federica Ottone and Enrico Prenna	
Walk, See, Know: Modelling Landscape Accessibilities	77
Enrico Cicalò, Arnaldo Cecchini, Nada Beretic, Roberto Busonera, Dario Canu and Andrea Causin	
Recording, management and returning of data for improving accessibility of public space involving users	
Ilaria Garofolo, Elisabeth Antonaglia and Barbara Chiarelli	
Multilevel Infrastructures	89
Claudia Di Girolamo	
The built environment as a determinant of the public health. An epidemiological survey	of the
walking behavior in Sardinia	-



Marco Dettori, Andrea Piana and Paolo Castiglia	
Shaping urban pedestrian mobility involving users: the Labac case study	98
Barbara Chiarelli, Silvia Grion and Ilaria Garofolo	
Spatial image of territories. The case study of Sardinia	102
Miriam Mastinu	
An Empirical Study on Factors of Perceived Walkability	108
Ivan Blečić, Dario Canu, Arnaldo Cecchini, Tanja Congiu, Giovanna Fancello and Giuseppe Andro	ea Trunfio
GPS Traking and Surveys Analysis of Tourists' Spatio-Temporal Behaviour. T	The case of Alghero
Ivan Dlažić Davie Carv. Awalde Caschini. Tanie Cargir Cicyanna Fancella and Circanna Andrew	
Ivan Blečić, Dario Canu, Arnaldo Cecchini, Tanja Congiu, Giovanna Fancello and Giuseppe And	
Triggers of urban innovation. The Case of Cavallerizza Reale in Turin  Roberta Guido	123
No more build, but regenerate and reuse	120
Cristiana Cellucci and Daniela Ladiana	126
A Reflection on Smart Governance in the new Metropolitan City of Cagliari	135
Chiara Garau, Ginevra Balletto and Paola Zamperlin	
R&S.U.E Resilient & Safe Urban Environment	143
Ester Zazzero	
Planning for S.M.A.R.T. (Specific, Measurable, Achievable, Resilient, Time-boun bottom up approach to lead knowledge-based tourism development in low der	nsity rural districts
Tanja Congiu, Maurizio Napolitano and Alessandro Plaisant	
Urban intersections effect on pedestrian accessibility	157
Ivan Blečić, Arnaldo Cecchini, Tanja Congiu, Dario Canu and Giovanna Fancello	
Built environment and health inequalities: results from a European research powerview of methods for assessing health impacts in urban areas	-
Enrico Eynard, Giulia Melis and Matteo Tabasso	
ESSP - Ecosystem Services and Spatial Planning	170
Graph Representations of Site and Species Relations in Ecological Complex Ne	tworks171
Gianni Fenu and Pier Luigi Pau	
Conflictual issues concerning land uses related to ecosystem services under the Habitats and Birds Directives	•
Federica Leone and Corrado Zoppi	
Assessment: land use and capacities to provide ecosystem service. The case stu	dy of Tertenia184
Maddalena Floris	
The Natura 2000 Network in the context of the Metropolitan City of Cagliari: of Habitat Suitability Approach (part one)	
Daniela Ruggeri and Ignazio Cannas	



The Natura 2000 Network in the context of the Metropolitan City of Cagliari: an example of Habitat Suitability Approach (part two, continued from part one)1	96
Ignazio Cannas and Daniela Ruggeri	
Ecosystem services within the appropriate assessment of land-use plans: exploring a potential integration2	02
Sabrina Lai	
Courtyards, Climate regulation services and Nature-based solutions: a modelling approach to support urban regeneration of empty spaces	08
Raffaele Pelorosso, Federica Gobattonia, Francesca Calace and Antonio Leone	
SC - Towards the Smart City22	13
A critical review of parameters within urban sustainability models: how much do soil and natur resources weight?2	
Floriana Zucaro	
The building aspect ratio for an energy efficient green network design2	20
Carmela Gargiulo and Andrea Tulisi	
Energy efficiency measures for building and their impact on the grid in a Middle East case study	
Paolo Lazzeroni, Sergio Olivero, Federico Stirano, Guido Zanzottera, Carlo Micono, Piercarlo Montaldo and Umberto Fabio Calì	
Energy consumption in hospitals: towards a new benchmark2	31
Romano Fistola and Marco Raimondo	
Urban Environmental Quality and Sustainability: a proposal for an evaluation method of Neighborhood Sustainable Assessment tools	38
Rocco Papa, Chiara Lombardi and Maria Rosa Tremiterra	
DIPENDE – a tool for energy planning of building districts based on energy performance certification data2	45
Ezilda Costanzo, Bruno Baldissara and Marco Rao	
Energy Efficiency and Participation: a double smart approach in LEO project2	51
Cristina Marietta, Giulia Melis and Maurizio Fantino	
Identify the sustainable level of local plans and urban sectors. Proposal for an operational procedure	58
Giuseppe Mazzeo	
Key Messages: a decision support system based on the integration between city and mobility .2	64
Carmela Gargiulo and Maria Rosa Tremiterra	
Accessibility and built environment surrounding metro stations: a GIS-based comparison of Naples line 1, Milan line 3 and London Jubilee line2	69
Rocco Papaa, Gerardo Carpentieria and Gennaro Angiello	
A GIS-based and socially participative procedure for the location of high vulnerability territoric functions	
Romano Fistola and Rosa Anna La Rocca	



Modelling and Assessing Pedestrian Isochrones around Public Transport Nodes: a People- Centred Perspective towards Smartness281
Silvia Rossetti, Michela Tiboni and David Vetturi
Households' willingness to pay in good and bad economy. The case study of Naples287
Carmela Gargiulo, Simona Panaro and Laura Russo
MGI - Social Media Geographic Information and collaborative mapping: exploring ew trends in spatial analysis
Social Media Geographic Information Visual Analytics295
Junia Borges, Ana Clara Moura, Priscila de Paula and Pedro Casagrande
Beyond social networks contents: how Social Media Geographic Information may support spatial planning analysis300
Pierangelo Massa, Roberta Floris and Michele Campagna
Social Media Geographic Information for urban space analysis: the case of Expo Milano 2015.307
Raffaele Gallo, Michele Campagna, Pierangelo Massa and Giovanni Rabino
The use of SMGI in supporting tourism planning practices: an innovative approach for the municipality of Cagliari313
Roberta Floris, Pierangelo Massa and Michele Campagna
Real society in virtual space: a new platform to share responsibilities319
Lucia Lupi, Alessio Antonini, Guido Boella and Eloheh Mason
Online tools for public engagement: case studies from Reykjavik325
Iva Bojic, Giulia Marra and Vera Naydenova
Comparing Traditional Maps with Twitter-Derived Maps: Exploring Differences and Similarities331
Stefano Pensa and Elena Masala
Mapping the food system in Turin
Luca Davico, Marina Bravi, Egidio Dansero, Gabriele Garnero, Paola Guerreschi, Federico Listello, Giacomo Pettenati, Paolo Tamborrin and Alessia Toldo
Crowdmap applied to Geoturism: Case Study of Chapada Diamantina BA - Brazil344
Pedro B. Casagrande , Nicole Rocha, Priscila Lisboa and Ana Clara Mourão Moura
MiraMap: an e-participation tool for Smart Peripheries
Francesca De Filippi, Cristina Coscia, Guido Boella, Alessio Antonini, Alessia Calafiore, Anna Cantini, Roberta Guido, Carlo Salaroglio, Luigi Sanasi and Claudio Schifanella
Production of spatial representations through collaborative mapping. An experiment356
Angioletta Voghera, Rossella Crivello, Liliana Ardissono, Maurizio Lucenteforte, Adriano Savoca and Luigi La Riccia
JFePC - Urban Form and Perception of the City362
THE FRIENDLY CITY [LA CIUDAD AMABLE]. Andalusian Public Space Programme Awareness



Gaia Redaelli	
Space Syntax applied to the city of Milan	70
Valerio Cutini, Denise Farese and Giovanni Rabino	
Configurational Approaches to Urban Form: Empirical Test on the City of Nice (France)37	76
Giovanni Fusco and Michele Tirico	
Physical factors affecting the citizens' security feeling in communal spaces (case study:  BandarAbbas city)	33
Ali Shahdadi and Marziyeh Rezanejad	
Conurbations and resilience. When growth makes us fragile38	39
Valerio Cutini	
MPC - ICT Models: Planning for inclusive Communities39	)5
Virtual Environments as a Technological Interface between Cultural Heritage and the Sustainable Development of the City	96
Georgios Artopoulos	
Visualisation Tools in Grasshopper+Rhino3D to Improve Multi-Criteria Analysis in Urban Policie – Case Study of Pampulha, Brazil40	
Ana Clara Mourão Moura, Suellen R. Ribeiro, Diogo C. Gualdalupe and Silvio R. Motta	
Studies of Volumetric Potential in Pampulha, Brazil43	11
Suellen R. Ribeiro and Ana Clara Mourão Moura	
When the parametric modeling reveals a collapse in the future urban landscape: The case of Divinópolis – Minas Gerais/Brazil42	18
Diogo de Castro Guadalupe, Bruno Amaral de Andrade and Ana Clara Mourão Moura	
A Spatial Decision Support System for Industrial Re-Use	24
Alessia Movia and Maria Vittoria Santi	
How knowledge subjectivity affects decision-making: a Geodesign case study for the Cagliari Metro Area42	29
Elisabetta Anna Di Cesare, Roberta Floris and Michele Campagna	
Knowledge Organization for Community Revitalization: An Ontological Approach in Taranto Industrial City43	36
Rossella Stufano, Dino Borri, Domenico Camarda and Stefano Borgo	
Integrating VGI system in a Participatory Design Framework44	11
Alessia Calafiore, Junia Borges, Ana Clara Mourão Moura and Guido Boella	
Evaluation of social benefits generated by urban regeneration: a stated preference approach 44 Marta Bottero and Giulio Mondini	<del>1</del> 7
JRTL - Urban-Rural Transitional Landscapes45	53
Urban-rural-natural gradient analysis using CORINE data: an application to the Italian regions of Friuli Venezia Giulia, Umbria, and Calabria	



	Marco Vizzari, Sara Antognelli, Maurizia Sigura and Giuseppe Modica
	Liveability services in transitional landscapes: a spatial-MCDA model for assessment and
	<i>mapping</i> 461
	Sara Antognelli and Marco Vizzari
	Big data and environmental management: the perspectives of the Regional Environmental Information System of Sardinia, Italy468
	Andrea De Montis, Sabrina Lai, Nicoletta Sannio and Gianluca Cocco
	Quantifying transport infrastructures and settlement fragmentation: strategic measures for rural landscape planning474
	Andrea De Montis, Antonio Ledda, Vittorio Serra and Mario Barra
	Multi-temporal satellite imagery for soil sealing detection and urban growth mapping in the city of Ranchi (India)480
	Andrea Lessio, Vanina Fissore, Barbara Drusia and Enrico Borgogno-Mondino
	Temporal variation of ecological network's structure: some insights on the role of Natura 2000 sites
	Giuseppe Modica, Luigi Laudaria, Andrea De Montis, Simone Caschili, Maurizio Mulas, Amedeo Ganciu, Leonarda Dessena and Carmelo Riccardo Fichera
	Reducing land take and preserving land quality. A methodology for the application of the Lombardy Regional Law493
	Raffaele Sigon and Giulio Senes
	GIS advanced tools for urban growth reading and management for best practices in town-planning
	Enrico Borgogno-Mondino and Barbara Drusi
	The bioremediation of polluted areas as an opportunity to improve ecosystem services505
	Lorenzo Boccia, Alessandra Capolupo, Elena Cervelli, Stefania Pindozzi, Marina Rigillo and Maria Nicolina Ripa
	Landscape Bionomics: A Comparison Between Two Rural-Suburban Landscapes from Brussels and Milan512
	Vittorio Ingegnoli, Ernesto Marcheggiani, Hubert Gulinck, Fredrik Larouge and Andrea Galli
	Mapping Cilento: Visual analysis of geotagged Twitter data to study touristic flows in southern  Italy519
	Ernesto Marcheggiani, Alvin Chuac, Loris Servillo and Andrew Vande Moere
	Association between a spectral index and a landscape index for mapping and analysis of urban vegetation cover526
	Nicole A. da Rocha, Ítalo S. Sena, Bráulio M. Fonseca and Ana Clara Mourão Moura
M	MSD - Methods and Models for Sustainable Development532
	Mobility Flow Estimates at Sub-Regional level: an Application to Piedmont533
	Simone Landini, Sylvie Occelli
	A parametric method to analyze and enhance the cultural heritage and its context538  Roberto De Lotto, Veronica Gazzola, Cecilia Morelli di Popolo and Elisabetta Maria Venco
	Present State of Inbound Tourism in Japan and Factors of Destination Choice545